



**Healthy Parks** Healthy People

# COVID-19 Reoperation Planning

CPRS CORONA CONVERSATIONS WEBINAR

PARK OPERATIONS BREAKOUT

JUNE 26, 2020

# Overview

- Phase Roadmap
- Functions, Reopenings, and Services by Phase
- Questions?



# PROPOSED RE-OPENING PHASES

Phase 1

June to July 19. Re-opening of Park/Park Areas, Non-District/Permitted Day Camps, Specific Concessionaires

Phase 2

July 20. Re-opening of more Park/Park Areas, Limited Programming, More Concessionaires, Boating, Swim Areas, and Group Camp and Picnic Areas

Phase 3

Pending Public Health Directives. Reopen remaining Park/Park Areas, Expanded Programming, Possible (but likely limited) access to Visitor Centers, and Reservable Facilities

Phase 4

**Pending Public Health Directives**. Resumption of normal functions and reoperation of group picnics areas and group camps, all concessions, large scale special events, and all reservations.

#### PHASE 1: Parks & Park Areas to Reopen

#### June 1:


- Point Isabel Regional Shoreline
- Mission Peak Stanford Avenue Staging
- Roberts Recreation Area Ballfield

#### June 12:

- Sibley Old Tunnel Road
- Crown Beach Otis Parking lot
- MLK Jr. Tidewater

#### June 27:

Botanic Garden



# PHASE 1: Concessionaires & Special Uses

#### **Currently Open & Active!**

<ul> <li>May 4 Redwood Canyon G</li> </ul>
--

- May 9 Redwood Bowman Archery
- May 11 Tilden Golf
- May 15 Briones Archers
- May 15 Seabreeze Deli
- May 20 Lake Chabot Café
- May 23 Lake Chabot Marina Rentals
- June 1 Stables Private Lessons & Camps
- June 1 Mission Peak Hangliding
- June 4 Mudpuppy's & Sit and Stay Café
- June 6 Crown Beach Boardsports Retail
- June 13 Native Here Nursery





# PHASE 1: Concessionaires & Special Uses

#### **Coming Soon!**

- Mid-June: Equestrian Centers / Stables private
- Allow special uses to resume at Shadow via walk-in:
  - Open water swim
  - Portuguese Water Dogs



# PHASE 1: Permitted Day Camps




- Starting June 15: 7 Outside DayCamp Organizations @ 13 Locations
- More may be added in July & August
- Adhere to County/State guidelines:
  - Groups of 12
  - 3 weeks minimum
  - Camps actively mobile through walking and hiking programs
- Utilize open public restrooms
- May bring own tables

#### PHASE 2: Parks/Park Areas to Reopen

#### **July 20:**

- ACT Restrooms
- Anthony Chabot Marciel Parking Lot, Family Picnic Areas
- Ardenwood Historic Farm
- Big Break Family Picnic Areas
- Black Diamond Mines Upper Parking Lot
- Briones Family Picnic Areas
- Carquinez Family Picnic Areas
- Contra Loma Parking Lot, Family Picnic Area
- Coyote Hills Family Picnic Areas, Parking Lot
- Crockett Hills Family Picnic Areas
- Crown Beach McKay Parking Lot, Family Picnic Areas
- Del Valle Regional Park Main gate, Family picnic areas
- Diablo Foothills Castle Rock Entrance, family picnic areas



#### PHASE 2: Parks/Park Areas to Reopen

#### **July 20:**

- Dry Creek / Pioneer Meyers Garden, Family Picnic Areas
- Garin Family Picnic Areas
- Kennedy Grove Family Picnic Areas
- Lake Chabot Boat Ramp, Family Picnic Areas
- Martinez Shoreline Family Picnic Areas
- Miller Knox Family Picnic Areas
- Oyster Bay Family Picnic Areas
- Point Pinole Family Picnic Areas
- Reinhardt Redwood Family Picnic Areas
- Shadow Cliffs Main Parking Lot, Family Picnic Areas
- Temescal South Parking Lot, Family Picnic Areas
- Tilden South Dr. & Lake Anza Swim Complex, Botanic Garden,
   Family Picnic Areas
- Wildcat Canyon Alvarado Picnic Areas



# **PHASE 2: Family Camping**

- Reopen campsites at Anthony Chabot Regional Park and Del Valle Regional Park
- Operate campgrounds at half capacity (every other campsite, No Cabins)
- No group camps (except those used for day use by day camps)
- Reservations Only
- 8-persons / 2 vehicles maximum capacity per campsite, same household/social bubble



# PHASE 2: Backpacking Camps



- Sibley, Sunol/Ohlone Wilderness, Anthony Chabot, Las Trampas, Morgan Territory, Round Valley, Mission Peak, Black Diamond Mines
- Limited capacity per site, same household / social bubble
- May reduce capacity for social distancing between campsites
- By Reservation Only

# PHASE 2: Family Picnicking

All parks to resume family picnicking with following modifications:

- Social distancing between tables 10 feet
- No reservations; first come, first served
- 8 person maximum from same household / social bubble
- Install educational signage
- Reduced Capacity Max. / Parking at Del Valle and Shadow Cliffs – Social Distancing



# PHASE 2: Boating and Vessel Inspection

- Contra Loma, Del Valle, Shadow Cliffs, Quarry Lakes, Lake Chabot Regional Parks
- Implement Social Distancing Vessel Inspection Protocols
- Requires additional staff training for Quagga mussel inspection



# PHASE 2: Concessionaires & Special Uses

#### July 20th:

- Shadow Cliffs Marina
- Del Valle Marina
- Del Valle Watersports (?)
- Lake Anza Café (?)





#### PHASE 2: EBRPD Day Camps

- Limit to 12 people (10 Children 2 Adults)
- 3 week minimum (to allow for stability)
- Disinfection protocols / camper health screening
- Social distancing protocols (e.g. staggered dropoffs, 6' minimum activities, grab and go meals, designated restrooms)
- Response plans for sick campers
- Virtual Day Camp Option



#### PHASE 2: Programs

- Offer limited programs outside of Visitor Centers, focus on roving and demonstrations
- Follow social distancing protocols
- Continue virtual programming and selfguided programs
- Pre-registration Only



#### PHASE 2: Swim Areas



#### **July 20:**

- Gate Entry Swim Areas / Pools / Lagoons:
  - Contra Loma (maybe, lagoon repair project)
  - Cull Canyon
  - Diablo Foothills
  - Don Castro
  - Lake Anza
  - Lake Temescal
  - Roberts
- Reservation Only (11 AM 2 PM, 3 PM 6 PM)
- Social Distancing Protocols / Health Orders

# PHASE 2: Swim Areas (Continued)



#### **July 20:**

- Open Water
  - Del Valle
  - Shadow Cliffs
- Attendance capacity will be monitored through other checkpoints (e.g. kiosks)
  - As an example, Del Valle will limit capacity to 50% of the total available day use parking ~ 550 vehicles

#### PHASE 3: Parks and Park Areas to Reopen

- Tilden Indian Camp Parking Lot and Little Farm
- Lake Chabot Nike Road
- Pending direction from public health agencies:
  - Group Camps and Group Picnic Sites



#### PHASE 3: Concessionaires, Special Events, Reservable Facilities


Pending direction from public health agencies, allow limited-

capacity resumption of:

- Outdoor Recreation Classes
- Special events (e.g. races, etc.)
- Indoor Reservable Facilities (with capacity limits)
- High-Touch or High-Contact Concessions:
  - Merry Go Round
  - Train Rides
  - Group Lessons (Stables, Watersports)



# PHASE 3: Programs and Visitor Centers



- Pending direction from public health agencies, I&R will:
  - Expand Outdoor Recreation Programming (e.g. fishing and kayaking)
  - Increase Day Camp Capacity (12+)
  - Possibly allow limited access to Visitor Centers
- Offer schools live virtual field trips when schools resume

#### PHASE 4

Pending health directives, Phase 4 is resumption of all normal operations and activities:

 All parks and park areas open, group camps, picnic areas, and family camping back to full capacity

to full capacity

All Concessionaires reopened to full capacity

All Reservable Facilities available for events

All special events permissible

Visitor Centers Open

Programming and Camps back to full capacity

Everything's back to normal (?!)



# QUESTIONS / COMMENTS?

